

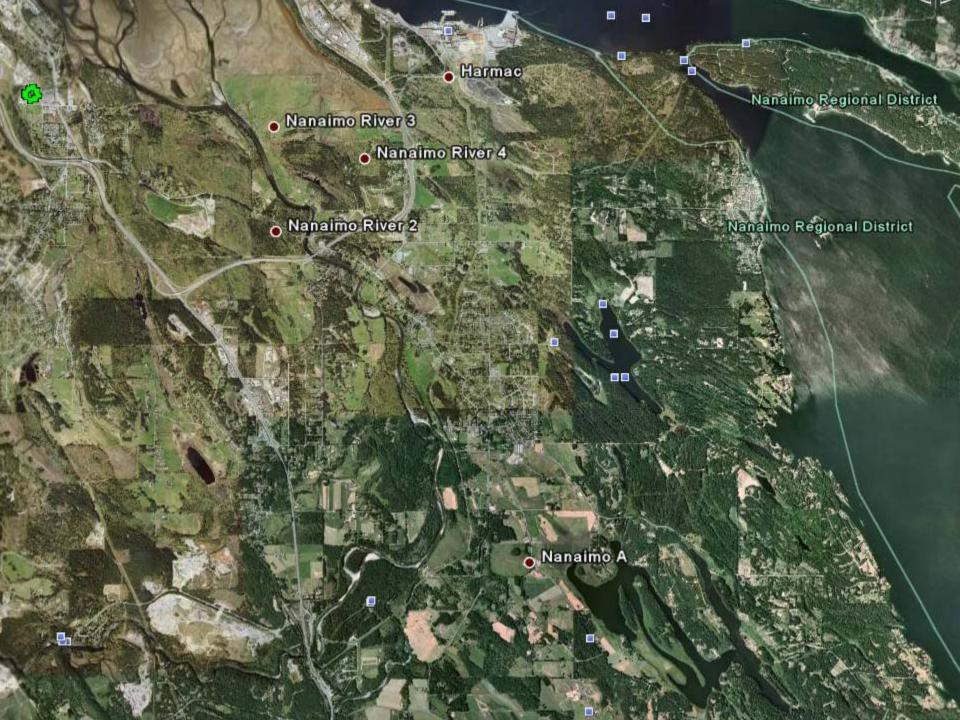
Local Planning for Agriculture



Wayne Haddow

Regional Agrologist Sustainable Agriculture Management Branch B.C. Ministry of Agriculture and Lands

Regional District of Nanaimo, Area 'A' OCP committee Cedar, B.C., March 23, 2009



Areas of Concentrated Population and Agricultural Activity

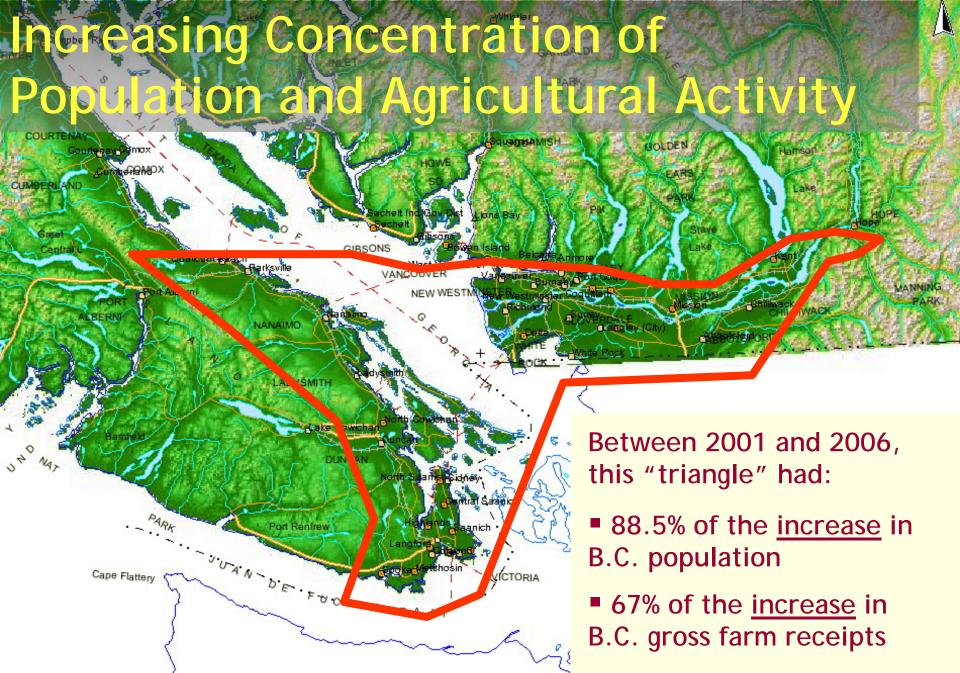
Two areas of BC:

- Thompson Okanagan
- Lower Mainland & South-East Vancouver Island

contain

- 2.7% of BC land area
- 81% of BC population
 (2006)
- 80% of BC annual gross farm receipts
 (2005)





Common "Urban" - Farm Interface Issues

Farm - side issues

- Proximity of houses or school limits spraying
- Theft of crop, equipment
- Vandalism
- Trespass -> recreation
- Runoff from urban uses

"Urban" - side issues

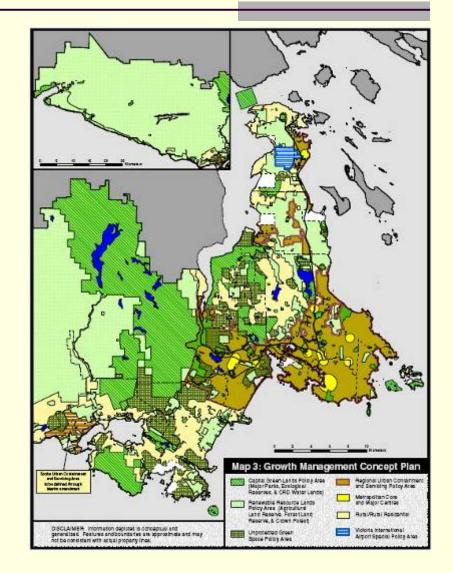
- Noise from machinery, equipment, bird-scare devices
- Odour from waste, composting
- Dust from exhaust fans, fields
- Chemical application



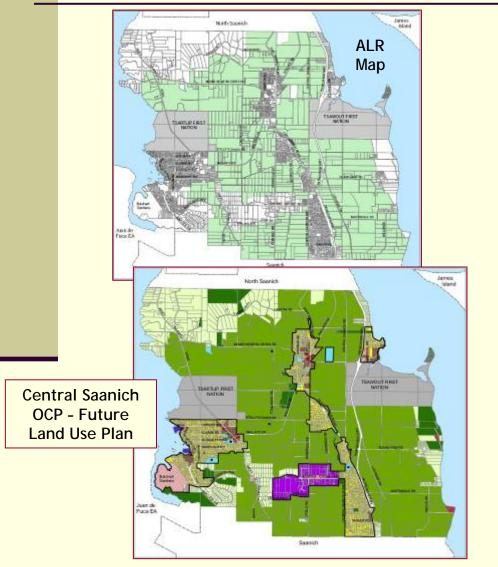
Regional Growth Strategy

- Policies & Maps

- Preserve the ALR
- Urban containment
- Infrastructure and servicing
 - Price of water for farms
- Economy
 - Primary agriculture
 - Processing & packaging
 - Agritourism



Official Community Plan - Policies & Maps



- Preserve the agricultural land base and the farming economy
- Direct growth to urban settlement areas
- Agriculture is economic development
- Consider irrigation water needs
- Zone industrial land for agro-industrial business
- Parks & trails respect farms

Zoning & other bylaws

- Input on agricultural components
- Allow flexibility in farm uses - for variations in local and world markets
- Regulations that are fair to farmers



Farm-friendly Subdivisions

- An approving officer may refuse a subdivision if: (Sec. 86 Land Title Act)
 - it would unreasonably interfere with nearby farm operations due to inadequate buffering or separation or
 - its road patterns would unreasonably or unnecessarily increase access to land in the ALR.



Promote compatible uses along farm / non-farm interfaces

- Establish a development permit area to protect farming
- Provision of buffering, covenants, or separation of development from farming on adjoining or reasonably adjacent land





Edge Planning Areas

300 m each side of ALR boundary

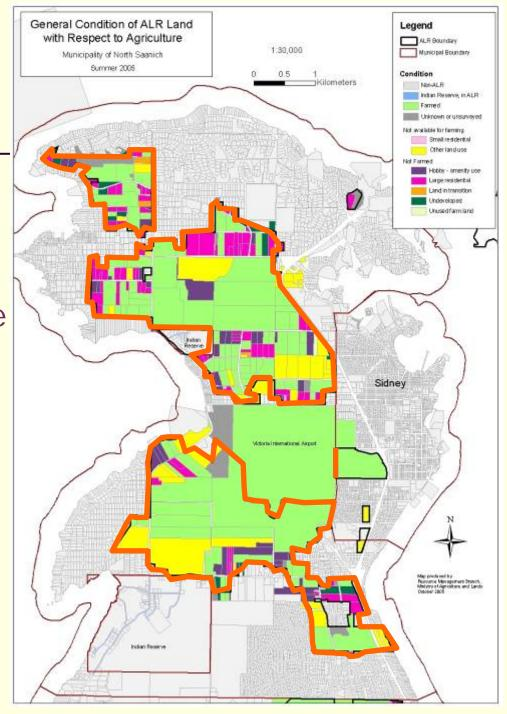


Example: Pitt Meadows a Vancouver suburb

- Most significant impacts are felt within this area
- Shared responsibility on both sides of the ALR boundary - urban side and farm side

Planning for Compatibility on the "Urban" Fringe

- Widest possible range of agricultural uses
- Ensure any regulation of agriculture along the edge is practical and workable
- Provide certainty of future activities on both sides of the boundary



Urban-side Tools

- Development Permit Area for protection of farming
- Buffers for screening & separation
- Edge signage & awareness package Subdivisions that respect farming's future
 - Close roads leading to farmland
- Disclosure statement on land title
- Rainwater control
- Larger setback from ALR



Urban-side Tools in Action



Farm Bylaw

Example Farm-side Tool

- A local government may regulate the conduct of farming, e.g.:
 - Buildings, equipment, storage
 - Control of noise, odour, dust
 - Visual buffers
- Requires approval of the Minister of Agriculture and Lands (FPPA)



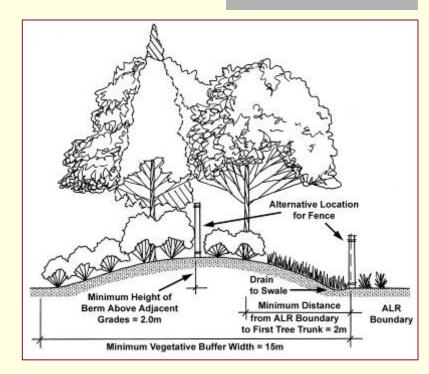




Urban-Farm Buffers

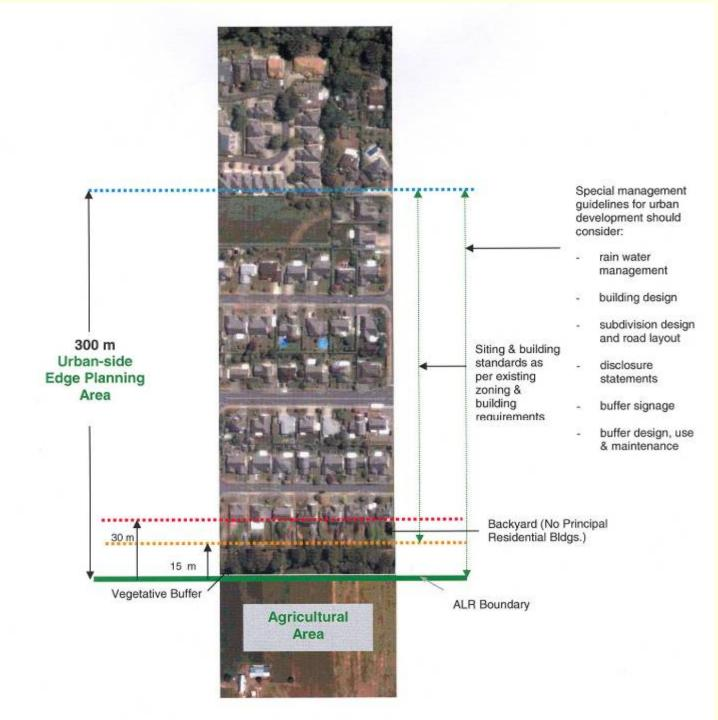
- Planting to limit noise, dust, visual, & trespass
- Retain existing natural features - woods, water, slope






Urbanside

Edge Planning Area Example



Farm-side Edge Planning Tools

- Farm management
- Building setbacks & orientation
- Visual buffers



Setback & Management Requirements

0-60 m

Certain structures

prohibited

60-100 m

Requirements for some structures

0-300 m Special management of:

- Manure
- Dust & fly control
- Hours of operation

Area outside of 300 m not affected by Edge Planning



ALR boundary

60 m from ALR

100 m from ALR

300 m from ALR boundary

Edge Planning...Outcomes



- 1. Urban-rural compatibility
- 2. Land uses optimized
- 3. Shared responsibility
- 4. Permanency of the current ALR boundary

Edge Planning Guide

www.agf.gov.bc.ca/resmgmt/sf/Publications.htm#edge

"Area A is to be come a leader in local Food production" It once was!





Maintain opportunities for

- Agriculture of all sizes and types.
 - Land use / Resource Inventory?



Agricultural Development

licies conomic Development arm of cal government. EDC towichan, EDS Courtenay Community Futures, Central Island. "Initiating and implementing special projects."

Strengthening Farming Web Site - Planning Resources

Guides, Standards

- Bylaw Development in Farming Areas
- Farm Practices in B.C.
- Edge Planning

Publications

- Growing Knowledge reports
- Agriculture plans
- Growing Together newsletters


Community Information


- Agri-team contacts
- Census data















Local Planning for Agriculture





www.al.gov.bc.ca/resmgmt/sf
Strengthening Farming Web Site